



**Croatian NSDI - An example of AGISEE country web-page** 

Vlado Cetl and Miljenko Lapaine





# Introduction



Not yet member of AGISEE? Open the membership page.

Main Menu			
<u>Home</u>			
Vision			
Mission			
<u>Organization</u>			
<u>Press Release</u>			
Membership			
<u>Spatial Data</u> <u>Infrastructure</u>			
AGISEE Conferences			
News and Information			
<u>Useful Links</u>			
Contact Us			
Membership Login			
Username:			
Password:			
Sign in			
Forgotten Password? Click here!			

# The Association for Geospatial Information in South-East Europe (AGISEE) aims at promoting geospatial data use and building Spatial Data Infrastructures in the region of South-East Europe. AGISEE is a non-for-profit organization which supports the needs of all groups of the society in South-East Europe for access to, sharing and use of geospatial information (GI). To this end, AGISEE works towards the development of an infrastructure that will allow users globally and inter-regionally to access spatial data at a variety of scales from multiple sources that will ultimately appear seamless to the user. Want to become a member? Goto to membership on the left hand menu or click here! 3rd Croatian NSDI and INSPIRE Day and 7th Conference Cartography and Geoinformation Split, Croatia, September 14-16, 2011 Abstracts submission deadline and Registration deadline: August 15, 2011

ASSOCIATION FOR GEOSPATIAL INFORMATION IN SOUTH-EAST EUROPE

#### **Breaking News**

EUROGI/eSDI-Net sub-national SDIs Best Practices Awards 2011 Deadline extended

Call for Contributions to the AGISEE SDI Workshop in Split, Croatia

OGC and AGISEE begin activities in South-East Europe





### **Guidelines**

- AGISSE Country Pages
  - should provide an overview of the situation of SDIs in the countries of South- East Europe
  - should provide essential information about the countries to the members of AGISEE
  - information should be rather stable, as opposed to the news pages that show information that is changing rapidly
  - information should be provided by the members of AGISEE in a collaborative way
  - will be available on the member web site of AGISEE (Nothing is implemented yet)

2011-09-15



# **Guidelines**

# countries



4/18

- Albania ...
- Bosnia- Herzegovina ...
- Bulgaria ...
- Croatia ...
- Greece ...
- Kosovo ...
- Macedonia ...
- Montenegro ...
- Romania ...
- Slovenia ...
- Serbia ...
- Turkey ...



# **Guidelines**

# Based on INSPIRE Monitoring and Reporting

- SDI situation (contents)
  - Laws and Policies
  - Metadata
  - Data
  - Organizations
  - Use of SDI and good practices
  - Technology
  - Standards
  - Education and Training
  - Use of Open Source



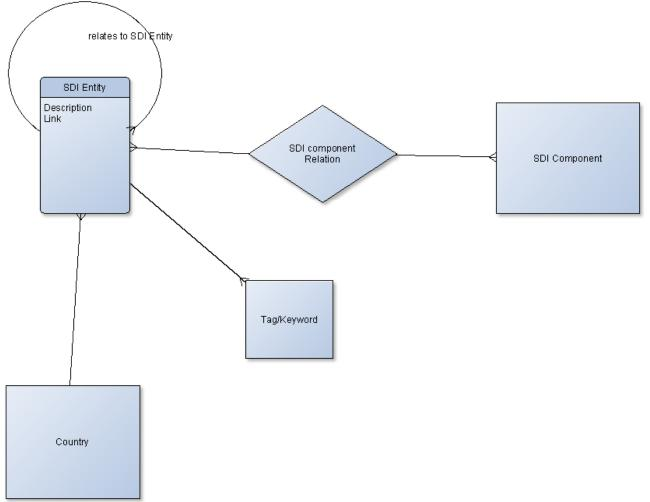


# Relations

AGISEE Web Site	GSDI	INSPIRE State of Play	INSPIRE components
Laws and Policies	Policies, financial resources	Legal framework and funding	Policy agreements on sharing and access
Metadata		Metadata	Metadata
Data	Data	Data for themes of the inspire annexes, thematic environmental data	Interoperability of data and services
Organizations	organizational remits, human resources	Coordination and organizational issues	Coordination and monitoring mechanisms
Use of SDI and good practices	delivery mechanisms	Use and efficiency of SDI	
Technology	Technologies	Network services	Network services and technologies
Standards	Standards	Standards	

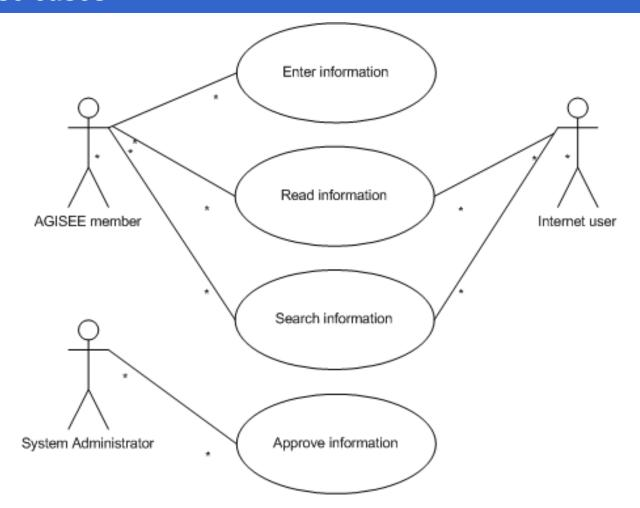


# **Data structure**





# **Use cases**











9/18

# SDI entity

- State Geodetic Administration (SGA) (Croatian NMCA)
- level national (NSDI)

# SDI components

- Laws and Policies
- Metadata
- Data
- Organizations
- Use of SDI and good practices
- Technology
- Standards
- Education and Training
- Use of Open Source





#### Laws and Policies

Law on state survey and the real property cadastre (2007)

#### Metadata

- The SGA is responsible for the establishment and maintenance of the metadata public service on the Internet (using a geo- portal), in a way that enables NSDI subjects to interactively maintain the data
- NSDI subjects are responsible for the regular maintenance of the data regarding their spatial data sets and services







#### Data

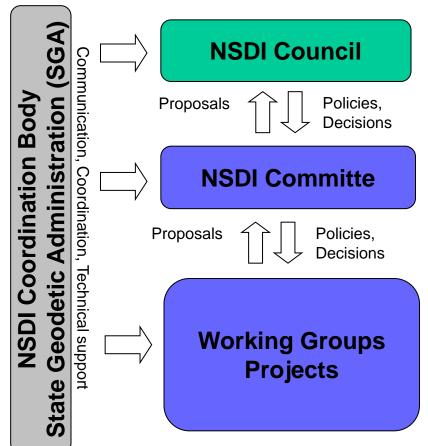
- all State Survey data and Real Property Cadastre data +
- hydrographic data
- data concerning roads
- data about protected areas or objects
- spatial planning data
- environment protection data
- data from georeferenced registers («the cadastre») kept in accordance with special regulations
- georeferenced statistical data
- geological, pedological and other specialized georeferenced data
- land registry data.





# **Organizations**











# Organizations

- state administration bodies
- regional and local self- government bodies
- public systems fully or majority owned by the Republic of Croatia
- natural person or legal entity entrusted with managing spatial data by the authorities
- natural person or legal entity who use the data and services contained in the NSDI and offer public services based on this data



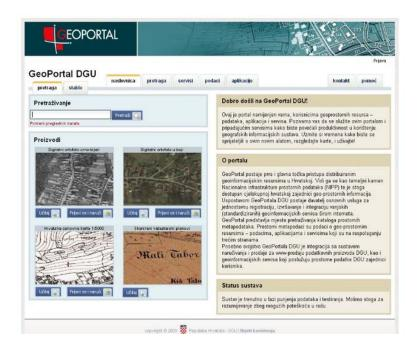


- Use of SDI and good practices
  - Ministry of Defence VOGIS Military GIS based on CROTIS (Croatian Topographic Information System) and SGA's topographic database
  - Ministry of Culture GIS for National parks and protected areas based on topographic maps, orthophotos and cadastral maps
  - Ministry of Agriculture, Fisheries and Rural Development - Land Parcel Identification System based on SGA's orthophotos and cadastral maps





- Technology
  - SGA Geoportal ESRI ArcIMS









- Standards
  - ISO/OGC standards
  - INSPIRE IR + TG
  - Data sharing agreement
- Education and Training
  - Workshops
  - Study "National Spatial Data Infrastructure in Republic of Croatia"
  - NSDI and Inspire national day
- Use of Open Source
  - N/A





# Next steps ...





- Implementation on the AGISEE Web page
- Data enter
- Data approvement
- Data publication

17/18

**Countries** 



# Thank you for your attention!

vcetl@geof.hr

mlapaine@geof.hr



